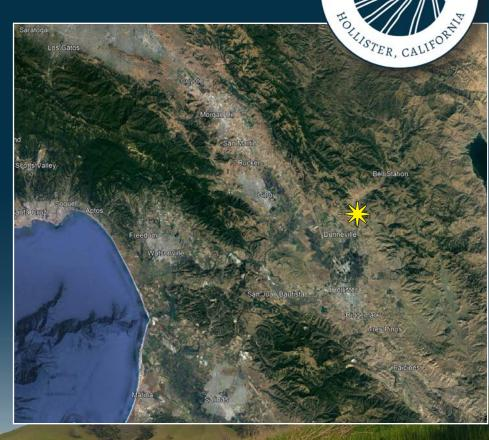




OFFERING HIGHLIGHTS

- 145.63± Acres of productive Pinot Noir & Chardonnay vines, including:
 - 122.15 ± Acres planted in 2000 farm, replant, or development to row crops
 - 23.48 ± Acres planted in 2015 to a strong Chardonnay block
- Two wells and a desirable groundwater basin that is not critically over-drafted
- Extremely fertile loam soils with over 98% of the farmable land in Class 1 Soils
- Three homes for rental income or labor housing and two storage buildings
- Excellent Santa Clara Valley location approximately 35 miles south of San Jose
- Available for \$4,000,000
- Motivated seller. Significant price reduction of 24±%.





PROPERTY DETAILS

ADDRESS 210 WALNUT AVENUE

HOLLISTER, CA 95023

COUNTY SANTA CLARA

APN 898-22-(026, 027)

AVAS CENTRAL COAST, SANTA CLARA VALLEY,

PACHECO PASS

ZONING AR-SR (AGRICULTURAL RANCHLANDS)

STRUCTURES 3 HOMES, STORAGE SHED, BARN

HOMES OFFER THE POTENTIAL FOR RENTAL


INCOME OR H2A/EMPLOYEE HOUSING

NEARBY CROPS LETTUCE, LEAFY GREANS, SPINACH, SPRING

NEARBY CROPS

MIX, PEPPERS, ONIONS, GARLIC, CARROTS

AND MORE



PLANTINGS & WATER

PLANTINGS

VINEYARD PLANTINGS 145.63 acres on disease resistant rootstock. See below.

BLOCK SUMMARY												
Block	Variety	Clone	Rootstock	Year	Spacing	Vines / Acre	Acres	Contract				
А	Pinot Noir	181	101-14	2000	6 x 7	1,037	21.28	Available				
В	Chardonnay	96	101-14	2000	6 x 7	1,037	10.09	Expires 2022				
С	Chardonnay	17 Robert Young	3309	2000	6 x 7	1,037	32.26	Expires 2022				
D	Pinot Noir	677	101-14	2000	6 x 7	1,037	25.45	Available				
E	Pinot Noir	08	110-R	2000	6 x 7	1,037	22.96	Available				
F	Pinot Noir	3309	110-R	2000	6 x 7	1,037	10.11	Available				
G	Chardonnay	17 Robert Young	1103P	2015	5 x 7	1,245	23.48	Expires 2022				
Total							145.63					

VINEYARD YIELDS

Approximately 5 to 8+ tons/acre, mechanically harvested. Blocks E and F are not being farmed for the 2022 season.

WATER


WATER SOURCE 2 agricultural wells (435± GPM), 1 domestic well

SGMA BASIN Gilroy-Hollister Valley – North San Benito (3–003.05)

SGMA BASIN STATUS Medium priority, **not** critically over-drafted

IRRIGATION SYSTEM Sand media filter station, PVC mainlines & sub-mains,

drip lines with 0.5 GPF emitters





SOILS


SOILS MAP





Soil Code	Soil Description	Acres	%	CAP
YaA	Yolo loam, 0 to 7 percent slopes, MLRA 14	152.5	81.18	1
SnAsb	Sorrento silt loam, 0 to 2 percent slopes, MLRA 14	5.9	3.15	1
Rg	Riverwash	26.3	14.02	-
LoF	Los Osos clay loam, 30 to 50 percent slopes, MLRA 15	0.7	0.37	6e
GbB	Garretson gravelly loam, 0 to 5 percent slopes	2.4	1.28	2e
Totals		187.8	100%	0.89





CONTACT



4231 Balboa Ave, Suite 311, San Diego, CA 92117 | CA DRE #02117631

CURTIS BUONO | 760.521.2501

curtis@peoplescompany.com CA Broker #01894905



263 Lincoln Ave Salinas, CA 93901 | CA DRE #01519647

JOE PIINI | 831.229.6913 joe@piinirealty.com CA DRE #01889295

JOHN PIINI | 831.809.2258

